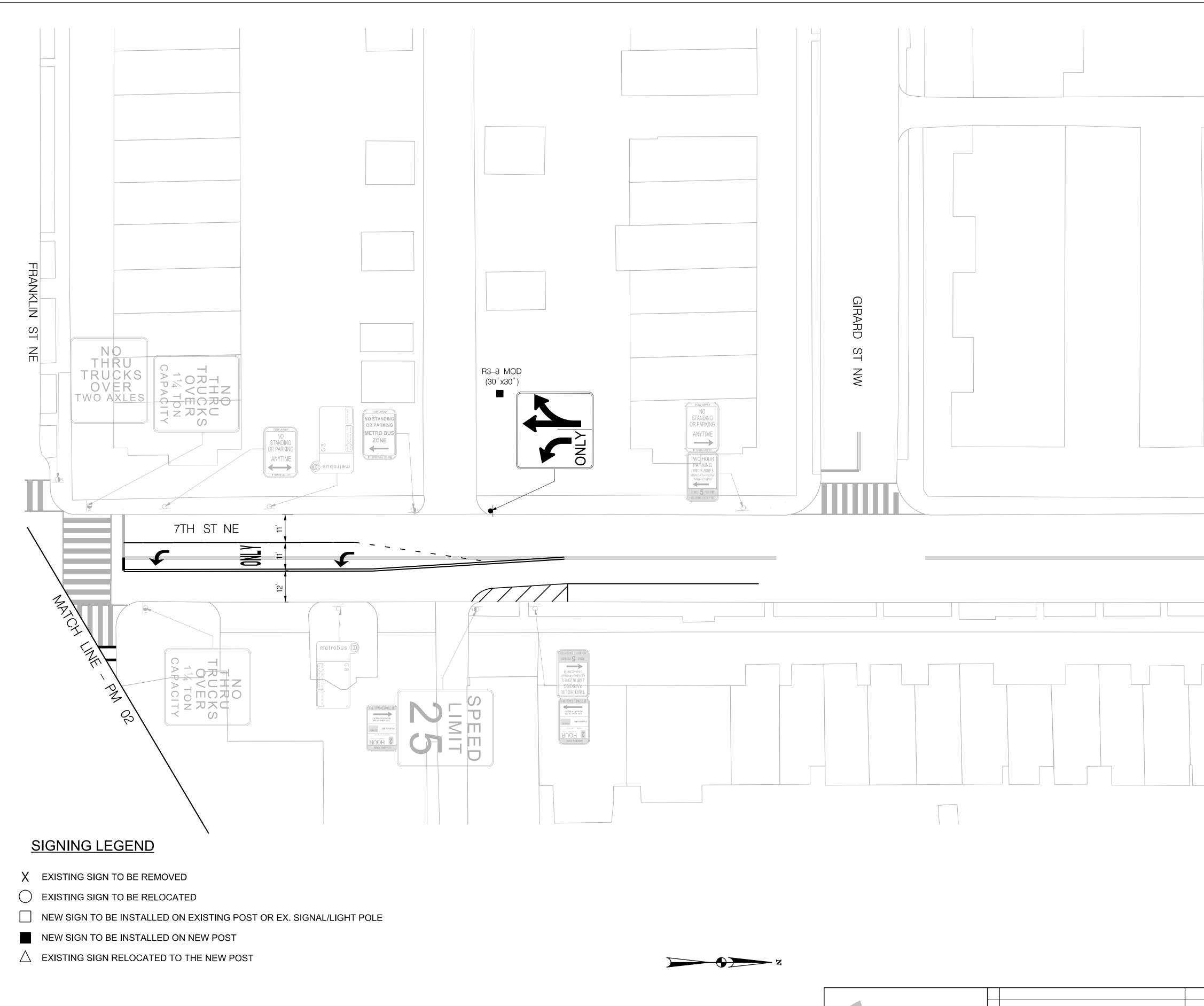


**INDEX OF SHEETS** TITLE SHEET 2-7. STRIPING LAYOUT PLANS

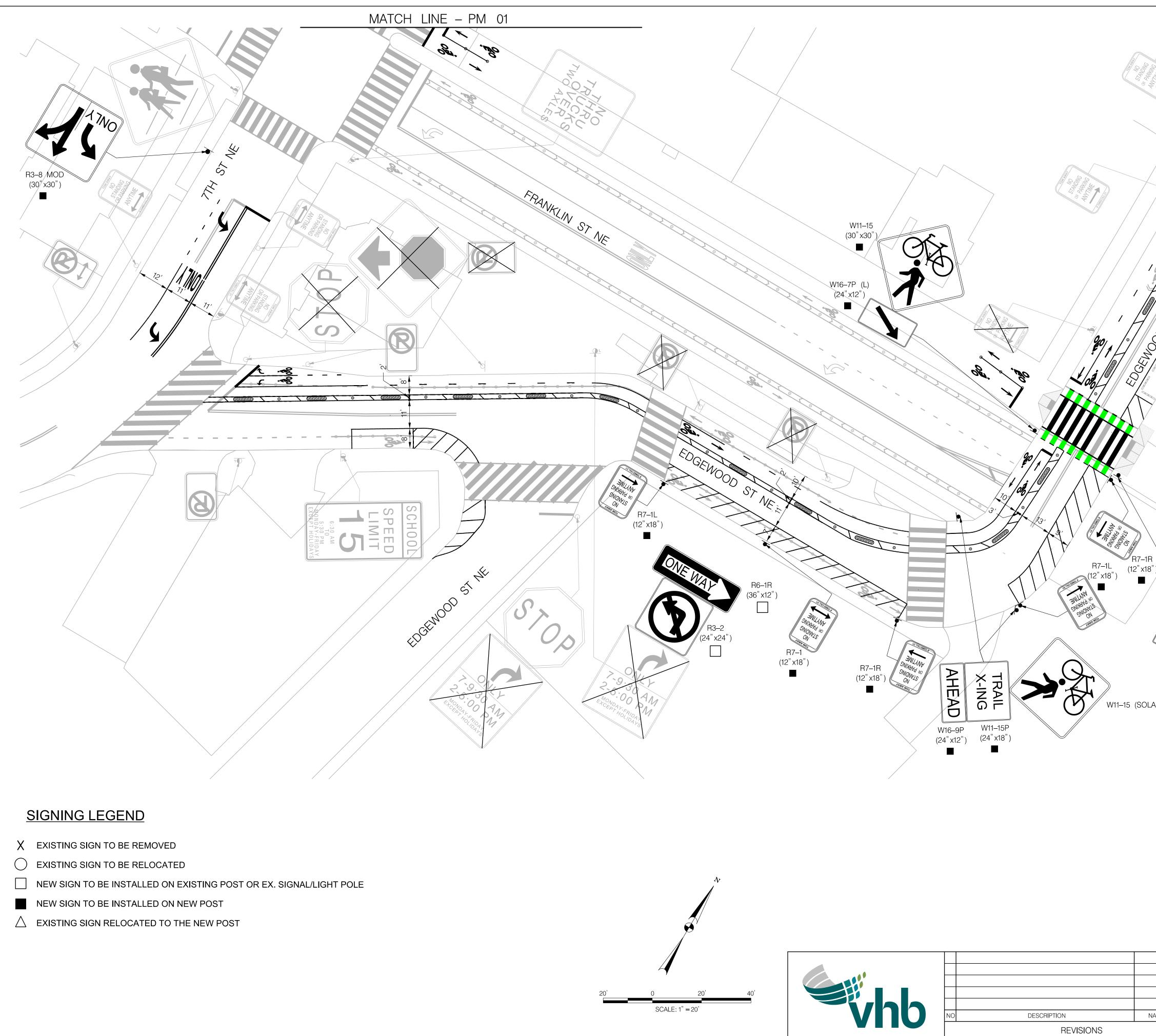
END PROJECT

	D.C. DEPARTMENT OF TRANSPORTATION PLANNING AND SUSTAINABILITY DIVISION ACTIVE TRANSPORTATION PROGRAM				
	EDGEWOOD ST NE/8TH ST NE LOCATION: FRANKLIN ST NE TO MONROE ST NE				
AME DATE	TITLE SHEET	DIVISION CHIEF DATE FILE SHEET 1 OF 7			

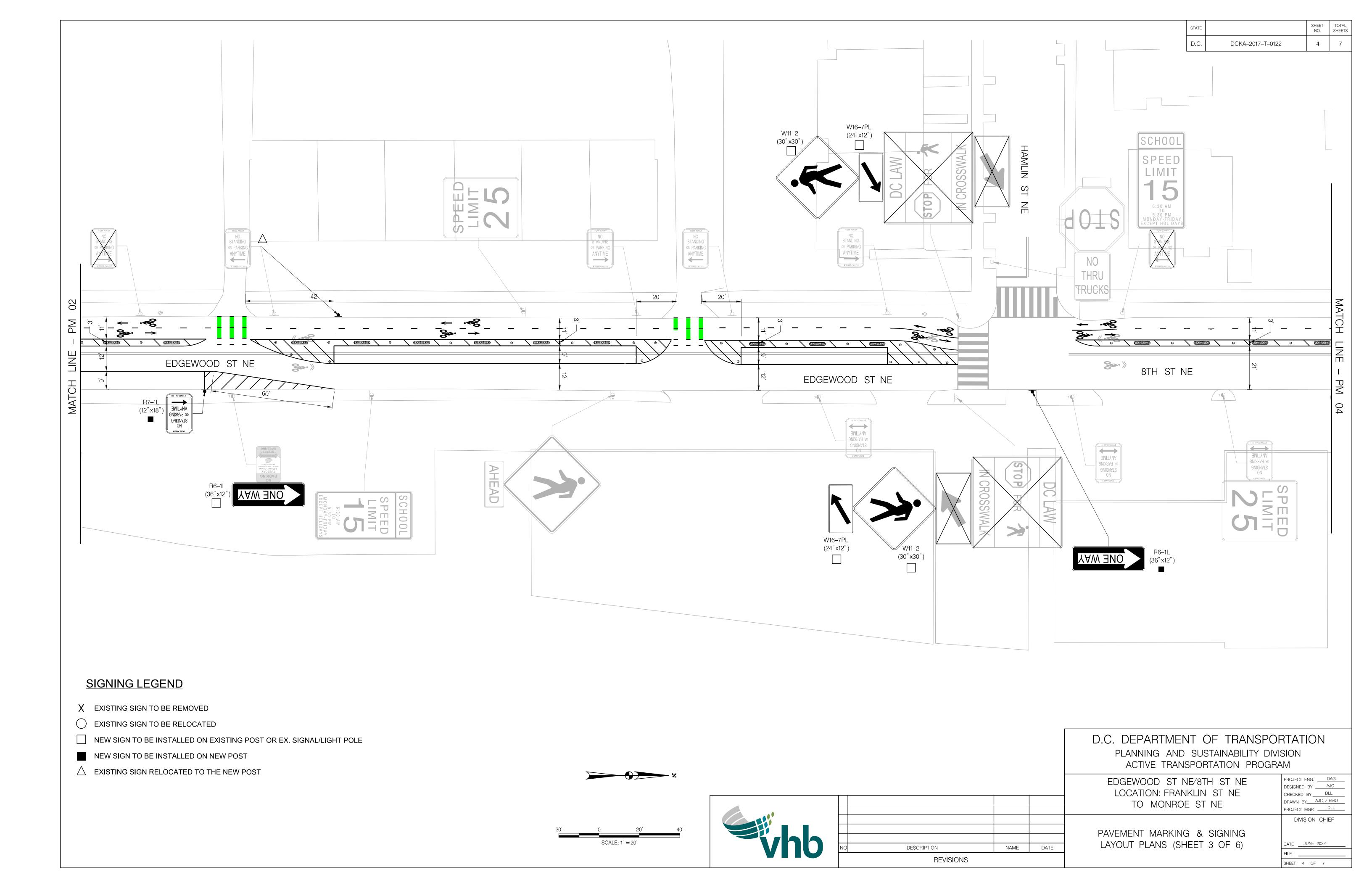


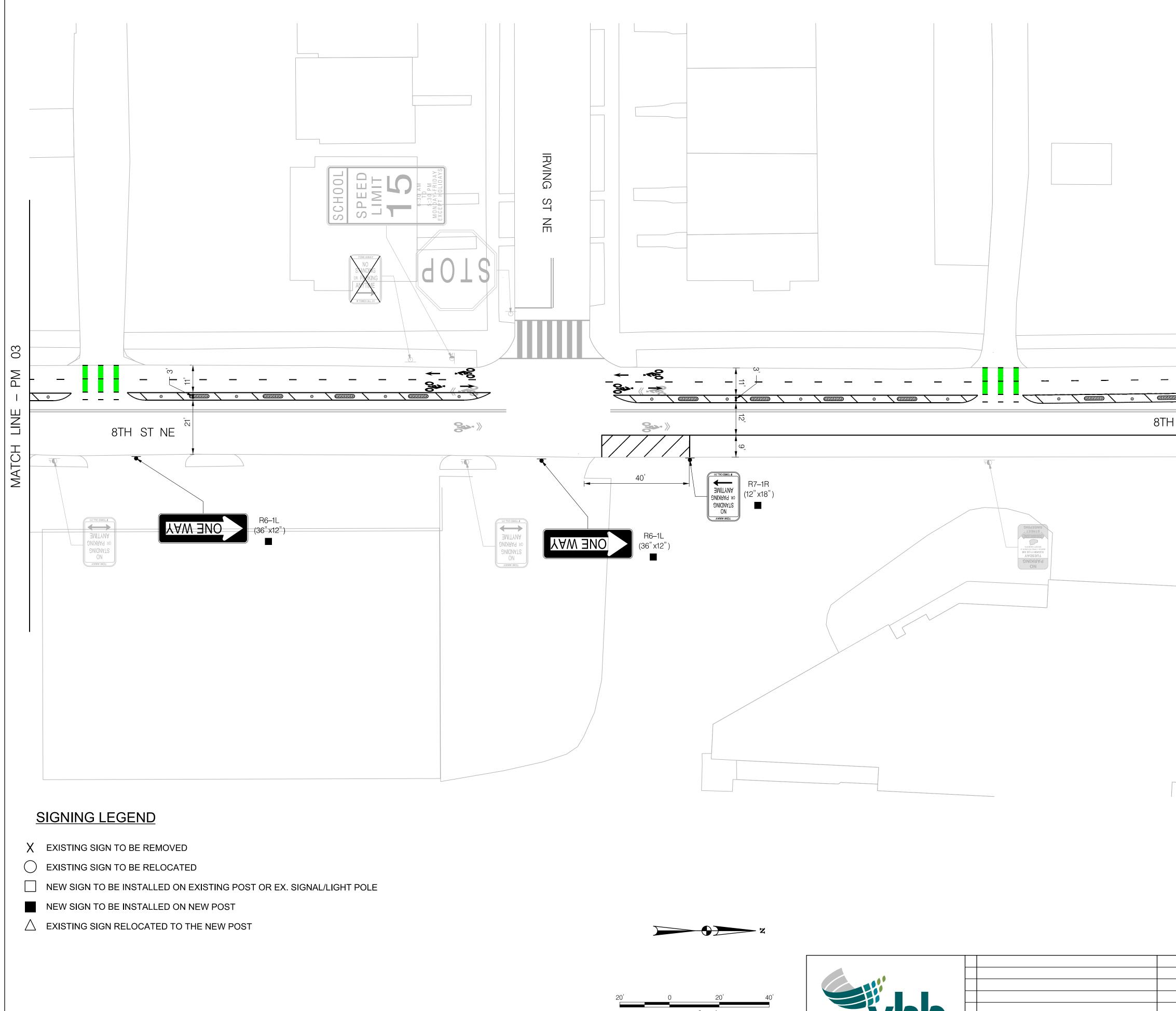


		STATE	CONTRACT NO.	SHEET NO.	TOTAL SHEETS
		D.C.	DCKA-2017-T-0122	2	7
				]	
	D.C. DEPARTMEN	NT O	F TRANSPOF	RTATION	
	PLANNING AND				
			ATION PROGRA		
				PROJECT ENG.	DAG
	EDGEWOOD ST N LOCATION: FRAN			DESIGNED BY	AJC DLL
	TO MONRO			DRAWN BY AJC	/ EMO
				PROJECT MGR.	DLL
		_		DIVISION CH	lIEF
	PAVEMENT MARKING				<u>,</u>
JAME DATE	LAYOUT PLANS (SH	HEET 1		DATE JUNE 2022	<u></u>
				SHEET 2 OF 7	



		OTATE	CONTRACT NO	SHEET	TOTAL
	MATA	STATE D.C.	CONTRACT NO. DCKA-2017-T-0122	NO.	SHEETS
	LINE				I
	MATCH LINE PM				
		03			
	· / / /				
A'A					
13, 17, 20		$\langle \rangle$			
		$\searrow$			
	9,	/			
5					
3	A Constant of the second secon				
	Constant of the second				
	Sol				
	SCHOOL SPER				
	SPEED LIMIT				
	6:30 EXCEPTAY-ERM HOLIDAYS				
	A VS				
B")					
	°€)				
	W11–15 (30" x30")				
	₩16–7P (L)				
	(24" x12")				
.ar powered lei					
(30" x30") ■	D - OF HORAL)				
			TRANSPORTA	ΓΙΟΝ	
			AINABILITY DIVISION ATION PROGRAM		
	EDGEWOOD S			ENG. C	'JC
	LOCATION: FF			D BYD BYAJC / MGR[	EMO
			DIV	ISION CHI	
NAME DATE	PAVEMENT MARK		OF 6)	JUNE 2022	
			FILE	3 OF 7	



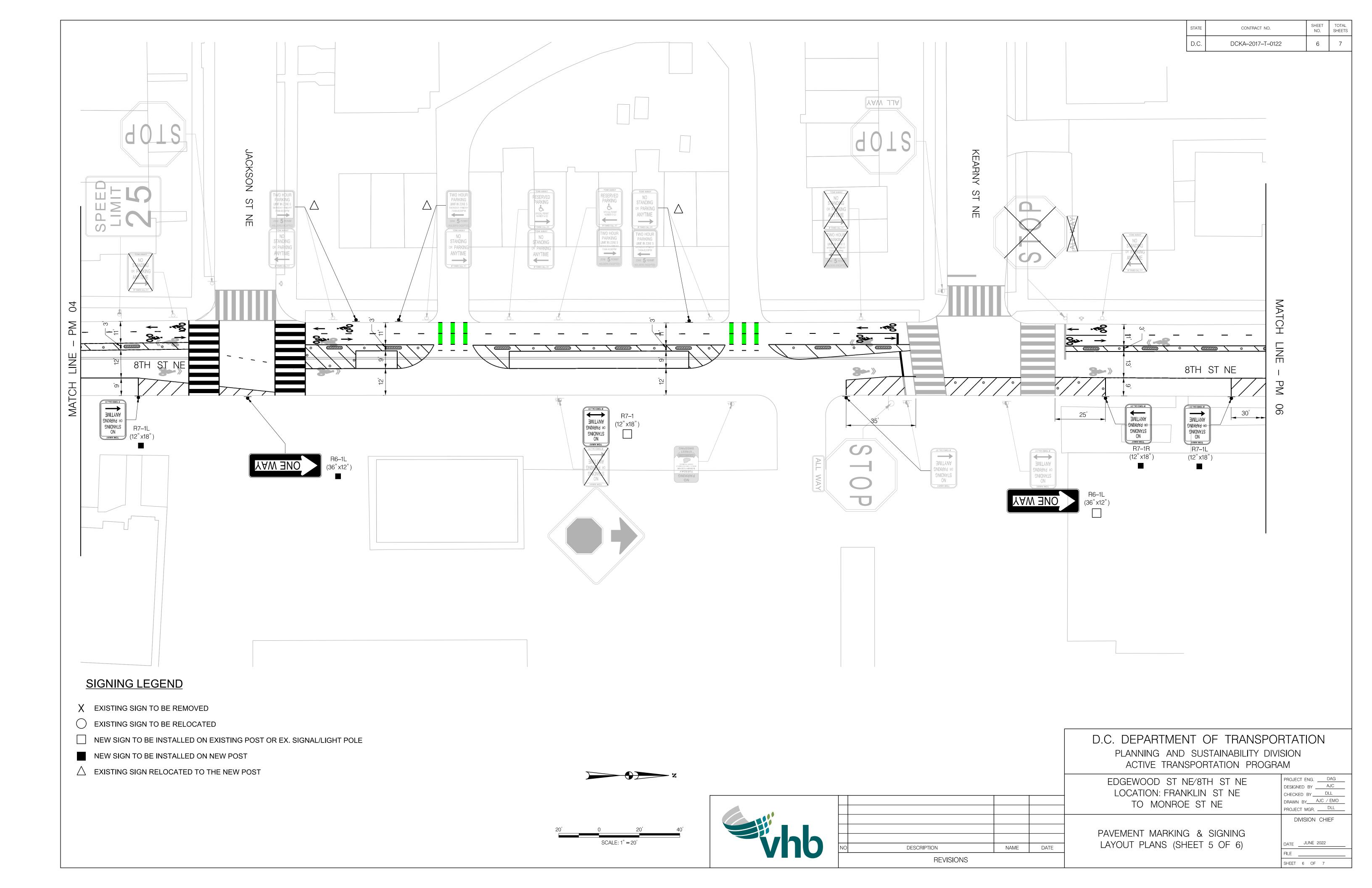


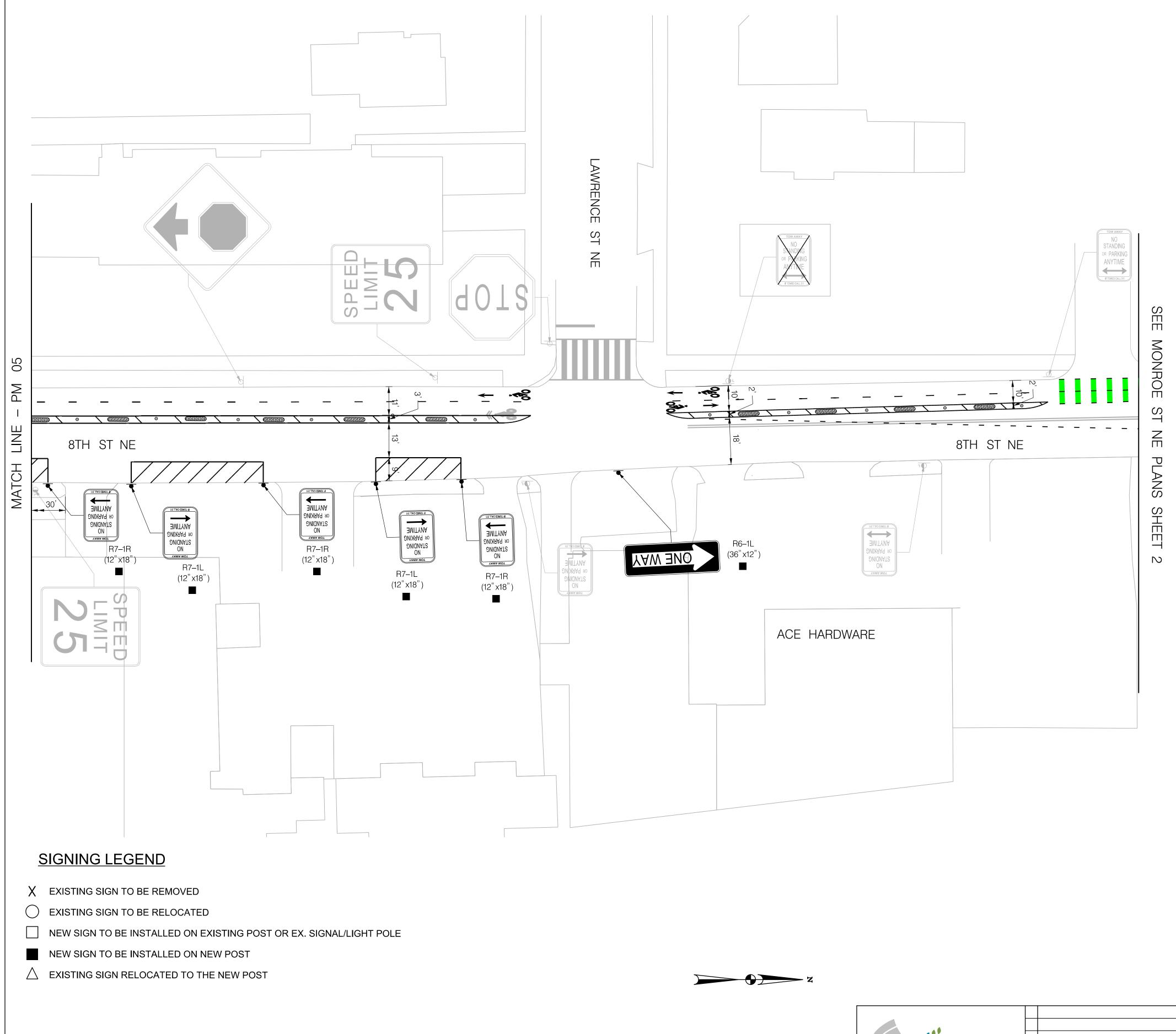
SCALE: 1" = 20'

REVISIONS

DESCRIPTION

		STATE	CONTRACT NO.	SHEET NO.	TOTAL SHEETS
		D.C.	DCKA-2017-T-0122	5	7
				<u> </u>	<b></b>
	_				
	_				
	1				
	Ч С Н				
	MATCH LINE				
H ST NE					
	_ I				
	PM				
	PM 05				
	_				
			TRANSPORTA		
			AINABILITY DIVISIO		
			TION PROGRAM	-	
	EDGEWOOD			ECT ENG[	DAG
	LOCATION: F		ST NE CHEC		LL
		NROE ST N	PROJI	ECT MGR	
	PAVEMENT MAR	KING & QI		DIVISION CHI	
NAME DATE	LAYOUT PLANS		OF 6) DATE	JUNE 2022	
			FILE		
	ı		Grief I	1	







D.C. DEPARTMENT OF TRANSPORTATION           PLANNING AND SUSTAINABILITY DIVISION           ACTIVE TRANSPORTATION PROGRAM           EDGEWOOD ST NEWTH ST NE           EDGEWOOD ST NEWTH ST NE           LOCATION: FRANKLIN ST NE           TO MONROE ST NE           PAVEMENT MARKING & SIGNING           LIVOUT PLANS (SHEET 6 CF 6)			D.C. D	CKA-2017-T-0122	7	7
PLANNING AND SUSTAINABILITY DIVISION         ACTIVE TRANSPORTATION PROGRAM         EDGEWOOD ST NE/8TH ST NE         LOCATION: FRANKLIN ST NE         TO MONROE ST NE         PROJECT MGR.         DIL         DRAWN BYAUC / EMO         PROJECT MGR.         DIL         DRAWN BY						
PLANNING AND SUSTAINABILITY DIVISION         ACTIVE TRANSPORTATION PROGRAM         EDGEWOOD ST NE/8TH ST NE         LOCATION: FRANKLIN ST NE         TO MONROE ST NE         PROJECT MGR.         DIL         DRAWN BYAUC / EMO         PROJECT MGR.         DIL         DRAWN BY						
PLANNING AND SUSTAINABILITY DIVISION         ACTIVE TRANSPORTATION PROGRAM         EDGEWOOD ST NE/8TH ST NE         LOCATION: FRANKLIN ST NE         TO MONROE ST NE         PROJECT MGR.         DIL         DRAWN BYAUC / EMO         PROJECT MGR.         DIL         DRAWN BY						
PLANNING AND SUSTAINABILITY DIVISION         ACTIVE TRANSPORTATION PROGRAM         EDGEWOOD ST NE/8TH ST NE         LOCATION: FRANKLIN ST NE         TO MONROE ST NE         PROJECT MGR.         DIL         DRAWN BYAUC / EMO         PROJECT MGR.         DIL         DRAWN BY						
PLANNING AND SUSTAINABILITY DIVISION         ACTIVE TRANSPORTATION PROGRAM         EDGEWOOD ST NE/8TH ST NE         LOCATION: FRANKLIN ST NE         TO MONROE ST NE         PROJECT MGR.         DIL         DRAWN BYAUC / EMO         PROJECT MGR.         DIL         DRAWN BY						
PLANNING AND SUSTAINABILITY DIVISION         ACTIVE TRANSPORTATION PROGRAM         EDGEWOOD ST NE/8TH ST NE         LOCATION: FRANKLIN ST NE         TO MONROE ST NE         PROJECT MGR.         DIL         DRAWN BYAUC / EMO         PROJECT MGR.         DIL         DRAWN BY						
PLANNING AND SUSTAINABILITY DIVISION         ACTIVE TRANSPORTATION PROGRAM         EDGEWOOD ST NE/8TH ST NE         LOCATION: FRANKLIN ST NE         TO MONROE ST NE         PROJECT MGR.         DIL         DRAWN BYAUC / EMO         PROJECT MGR.         DIL         DRAWN BY						
PLANNING AND SUSTAINABILITY DIVISION         ACTIVE TRANSPORTATION PROGRAM         EDGEWOOD ST NE/8TH ST NE         LOCATION: FRANKLIN ST NE         TO MONROE ST NE         PROJECT MGR.         DIL         DRAWN BYAUC / EMO         PROJECT MGR.         DIL         DRAWN BY						
PLANNING AND SUSTAINABILITY DIVISION         ACTIVE TRANSPORTATION PROGRAM         EDGEWOOD ST NE/8TH ST NE         LOCATION: FRANKLIN ST NE         TO MONROE ST NE         PROJECT MGR.         DIL         DRAWN BYAUC / EMO         PROJECT MGR.         DIL         DRAWN BY						
PLANNING AND SUSTAINABILITY DIVISION         ACTIVE TRANSPORTATION PROGRAM         EDGEWOOD ST NE/8TH ST NE         LOCATION: FRANKLIN ST NE         TO MONROE ST NE         PROJECT MGR.         DIL         DRAWN BYAUC / EMO         PROJECT MGR.         DIL         DRAWN BY						
PLANNING AND SUSTAINABILITY DIVISION         ACTIVE TRANSPORTATION PROGRAM         EDGEWOOD ST NE/8TH ST NE         LOCATION: FRANKLIN ST NE         TO MONROE ST NE         PROJECT MGR.         DIL         DRAWN BYAUC / EMO         PROJECT MGR.         DIL         DRAWN BY						
PLANNING AND SUSTAINABILITY DIVISION         ACTIVE TRANSPORTATION PROGRAM         EDGEWOOD ST NE/8TH ST NE         LOCATION: FRANKLIN ST NE         TO MONROE ST NE         PROJECT MGR.         DIL         DRAWN BYAUC / EMO         PROJECT MGR.         DIL         DRAWN BY						
PLANNING AND SUSTAINABILITY DIVISION         ACTIVE TRANSPORTATION PROGRAM         EDGEWOOD ST NE/8TH ST NE         LOCATION: FRANKLIN ST NE         TO MONROE ST NE         PROJECT MGR.         DIL         DRAWN BYAUC / EMO         PROJECT MGR.         DIL         DRAWN BY						
PLANNING AND SUSTAINABILITY DIVISION         ACTIVE TRANSPORTATION PROGRAM         EDGEWOOD ST NE/8TH ST NE         LOCATION: FRANKLIN ST NE         TO MONROE ST NE         PROJECT MGR.         DIL         DRAWN BYAUC / EMO         PROJECT MGR.         DIL         DRAWN BY						
PLANNING AND SUSTAINABILITY DIVISION         ACTIVE TRANSPORTATION PROGRAM         EDGEWOOD ST NE/8TH ST NE         LOCATION: FRANKLIN ST NE         TO MONROE ST NE         PROJECT MGR.         DIL         DRAWN BYAUC / EMO         PROJECT MGR.         DIL         DRAWN BY						
PLANNING AND SUSTAINABILITY DIVISION         ACTIVE TRANSPORTATION PROGRAM         EDGEWOOD ST NE/8TH ST NE         LOCATION: FRANKLIN ST NE         TO MONROE ST NE         PROJECT MGR.         DIL         DRAWN BYAUC / EMO         PROJECT MGR.         DIL         DRAWN BY						
PLANNING AND SUSTAINABILITY DIVISION         ACTIVE TRANSPORTATION PROGRAM         EDGEWOOD ST NE/8TH ST NE         LOCATION: FRANKLIN ST NE         TO MONROE ST NE         PROJECT MGR.         DIL         DRAWN BYAUC / EMO         PROJECT MGR.         DIL         DRAWN BY						
PLANNING AND SUSTAINABILITY DIVISION         ACTIVE TRANSPORTATION PROGRAM         EDGEWOOD ST NE/8TH ST NE         LOCATION: FRANKLIN ST NE         TO MONROE ST NE         PROJECT MGR.         DIL         DRAWN BYAUC / EMO         PROJECT MGR.         DIL         DRAWN BY						
PLANNING AND SUSTAINABILITY DIVISION         ACTIVE TRANSPORTATION PROGRAM         EDGEWOOD ST NE/8TH ST NE         LOCATION: FRANKLIN ST NE         TO MONROE ST NE         PROJECT MGR.         DIL         DRAWN BYAUC / EMO         PROJECT MGR.         DIL         DRAWN BY						
PLANNING AND SUSTAINABILITY DIVISION         ACTIVE TRANSPORTATION PROGRAM         EDGEWOOD ST NE/8TH ST NE         LOCATION: FRANKLIN ST NE         TO MONROE ST NE         PROJECT MGR.         DIL         DRAWN BYAUC / EMO         PROJECT MGR.         DIL         DRAWN BY						
PLANNING AND SUSTAINABILITY DIVISION         ACTIVE TRANSPORTATION PROGRAM         EDGEWOOD ST NE/8TH ST NE         LOCATION: FRANKLIN ST NE         TO MONROE ST NE         PROJECT MGR.         DIL         DRAWN BYAUC / EMO         PROJECT MGR.         DIL         DRAWN BY						
PLANNING AND SUSTAINABILITY DIVISION         ACTIVE TRANSPORTATION PROGRAM         EDGEWOOD ST NE/8TH ST NE         LOCATION: FRANKLIN ST NE         TO MONROE ST NE         PROJECT MGR.         DIL         DRAWN BYAUC / EMO         PROJECT MGR.         DIL         DRAWN BY						
PLANNING AND SUSTAINABILITY DIVISION         ACTIVE TRANSPORTATION PROGRAM         EDGEWOOD ST NE/8TH ST NE         LOCATION: FRANKLIN ST NE         TO MONROE ST NE         PROJECT MGR.         DIL         DRAWN BYAUC / EMO         PROJECT MGR.         DIL         DRAWN BY						
PLANNING AND SUSTAINABILITY DIVISION         ACTIVE TRANSPORTATION PROGRAM         EDGEWOOD ST NE/8TH ST NE         LOCATION: FRANKLIN ST NE         TO MONROE ST NE         PROJECT MGR.         DIL         DRAWN BYAUC / EMO         PROJECT MGR.         DIL         DRAWN BY						
PLANNING AND SUSTAINABILITY DIVISION         ACTIVE TRANSPORTATION PROGRAM         EDGEWOOD ST NE/8TH ST NE         LOCATION: FRANKLIN ST NE         TO MONROE ST NE         PROJECT MGR.         DIL         DRAWN BYAUC / EMO         PROJECT MGR.         DIL         DRAWN BY						
PLANNING AND SUSTAINABILITY DIVISION         ACTIVE TRANSPORTATION PROGRAM         EDGEWOOD ST NE/8TH ST NE         LOCATION: FRANKLIN ST NE         TO MONROE ST NE         PROJECT MGR.         DIL         DRAWN BYAUC / EMO         PROJECT MGR.         DIL         DRAWN BY						
PLANNING AND SUSTAINABILITY DIVISION         ACTIVE TRANSPORTATION PROGRAM         EDGEWOOD ST NE/8TH ST NE         LOCATION: FRANKLIN ST NE         TO MONROE ST NE         PROJECT MGR.         DIL         DRAWN BYAUC / EMO         PROJECT MGR.         DIL         DRAWN BY						
PLANNING AND SUSTAINABILITY DIVISION         ACTIVE TRANSPORTATION PROGRAM         EDGEWOOD ST NE/8TH ST NE         LOCATION: FRANKLIN ST NE         TO MONROE ST NE         PROJECT MGR.         DIL         DRAWN BYAUC / EMO         PROJECT MGR.         DIL         DRAWN BY						
PLANNING AND SUSTAINABILITY DIVISION         ACTIVE TRANSPORTATION PROGRAM         EDGEWOOD ST NE/8TH ST NE         LOCATION: FRANKLIN ST NE         TO MONROE ST NE         PROJECT MGR.         DIL         DRAWN BYAUC / EMO         PROJECT MGR.         DIL         DRAWN BY						
PLANNING AND SUSTAINABILITY DIVISION         ACTIVE TRANSPORTATION PROGRAM         EDGEWOOD ST NE/8TH ST NE         LOCATION: FRANKLIN ST NE         TO MONROE ST NE         PROJECT MGR.         DIL         DRAWN BYAUC / EMO         PROJECT MGR.         DIL         DRAWN BY						
PLANNING AND SUSTAINABILITY DIVISION         ACTIVE TRANSPORTATION PROGRAM         EDGEWOOD ST NE/8TH ST NE         LOCATION: FRANKLIN ST NE         TO MONROE ST NE         PROJECT MGR.         DIL         DRAWN BYAUC / EMO         PROJECT MGR.         DIL         DRAWN BY						
PLANNING AND SUSTAINABILITY DIVISION         ACTIVE TRANSPORTATION PROGRAM         EDGEWOOD ST NE/8TH ST NE         LOCATION: FRANKLIN ST NE         TO MONROE ST NE         PROJECT MGR.         DIL         DRAWN BYAUC / EMO         PROJECT MGR.         DIL         DRAWN BY						
PLANNING AND SUSTAINABILITY DIVISION         ACTIVE TRANSPORTATION PROGRAM         EDGEWOOD ST NE/8TH ST NE         LOCATION: FRANKLIN ST NE         TO MONROE ST NE         PROJECT MGR.         DIL         DRAWN BYAUC / EMO         PROJECT MGR.         DIL         DRAWN BY						
PLANNING AND SUSTAINABILITY DIVISION         ACTIVE TRANSPORTATION PROGRAM         EDGEWOOD ST NE/8TH ST NE         LOCATION: FRANKLIN ST NE         TO MONROE ST NE         PROJECT MGR.         DIL         DRAWN BYAUC / EMO         PROJECT MGR.         DIL         DRAWN BY						
PLANNING AND SUSTAINABILITY DIVISION         ACTIVE TRANSPORTATION PROGRAM         EDGEWOOD ST NE/8TH ST NE         LOCATION: FRANKLIN ST NE         TO MONROE ST NE         PROJECT MGR.         DIL         DRAWN BYAUC / EMO         PROJECT MGR.         DIL         DRAWN BY						
PLANNING AND SUSTAINABILITY DIVISION         ACTIVE TRANSPORTATION PROGRAM         EDGEWOOD ST NE/8TH ST NE         LOCATION: FRANKLIN ST NE         TO MONROE ST NE         PROJECT MGR.         DIL         DRAWN BYAUC / EMO         PROJECT MGR.         DIL         DRAWN BY						
PLANNING AND SUSTAINABILITY DIVISION         ACTIVE TRANSPORTATION PROGRAM         EDGEWOOD ST NE/8TH ST NE         LOCATION: FRANKLIN ST NE         TO MONROE ST NE         PROJECT MGR.         DIL         DRAWN BYAUC / EMO         PROJECT MGR.         DIL         DRAWN BY						
PLANNING AND SUSTAINABILITY DIVISION         ACTIVE TRANSPORTATION PROGRAM         EDGEWOOD ST NE/8TH ST NE         LOCATION: FRANKLIN ST NE         TO MONROE ST NE         PROJECT MGR.         DIL         DRAWN BYAUC / EMO         PROJECT MGR.         DIL         DRAWN BY						
PLANNING AND SUSTAINABILITY DIVISION         ACTIVE TRANSPORTATION PROGRAM         EDGEWOOD ST NE/8TH ST NE         LOCATION: FRANKLIN ST NE         TO MONROE ST NE         PROJECT MGR.         DIL         DRAWN BYAUC / EMO         PROJECT MGR.         DIL         DRAWN BY						
PLANNING AND SUSTAINABILITY DIVISION         ACTIVE TRANSPORTATION PROGRAM         EDGEWOOD ST NE/8TH ST NE         LOCATION: FRANKLIN ST NE         TO MONROE ST NE         PROJECT MGR.         DIL         DRAWN BYAUC / EMO         PROJECT MGR.         DIL         DRAWN BY						
PLANNING AND SUSTAINABILITY DIVISION         ACTIVE TRANSPORTATION PROGRAM         EDGEWOOD ST NE/8TH ST NE         LOCATION: FRANKLIN ST NE         TO MONROE ST NE         PROJECT MGR.         DIL         DRAWN BYAUC / EMO         PROJECT MGR.         DIL         DRAWN BY						
PLANNING AND SUSTAINABILITY DIVISION         ACTIVE TRANSPORTATION PROGRAM         EDGEWOOD ST NE/8TH ST NE         LOCATION: FRANKLIN ST NE         TO MONROE ST NE         PROJECT MGR.         DIL         DRAWN BYAUC / EMO         PROJECT MGR.         DIL         DRAWN BY						
PLANNING AND SUSTAINABILITY DIVISION         ACTIVE TRANSPORTATION PROGRAM         EDGEWOOD ST NE/8TH ST NE         LOCATION: FRANKLIN ST NE         TO MONROE ST NE         PROJECT MGR.         DIL         DRAWN BYAUC / EMO         PROJECT MGR.         DIL         DRAWN BY						
PLANNING AND SUSTAINABILITY DIVISION         ACTIVE TRANSPORTATION PROGRAM         EDGEWOOD ST NE/8TH ST NE         LOCATION: FRANKLIN ST NE         TO MONROE ST NE         PROJECT MGR.         DIL         DRAWN BYAUC / EMO         PROJECT MGR.         DIL         DRAWN BY						
PLANNING AND SUSTAINABILITY DIVISION         ACTIVE TRANSPORTATION PROGRAM         EDGEWOOD ST NE/8TH ST NE         LOCATION: FRANKLIN ST NE         TO MONROE ST NE         PROJECT MGR.         DIL         DRAWN BYAUC / EMO         PROJECT MGR.         DIL         DRAWN BY						
PLANNING AND SUSTAINABILITY DIVISION         ACTIVE TRANSPORTATION PROGRAM         EDGEWOOD ST NE/8TH ST NE         LOCATION: FRANKLIN ST NE         TO MONROE ST NE         PROJECT MGR.         DIL         DRAWN BYAUC / EMO         PROJECT MGR.         DIL         DRAWN BY						
ACTIVE TRANSPORTATION PROGRAM         EDGEWOOD ST NE/8TH ST NE         LOCATION: FRANKLIN ST NE         TO MONROE ST NE         PROJECT ENG.         DLL         DRAWN BY_AJC / EMO         PROJECT MGR.         DLL         DRAWN BY_AJC / EMO         PROJECT MGR.         DLL         DRAWN BY_AJC / EMO         PROJECT MGR.         DILL         DIVISION CHIEF         ATE         DATE						
EDGEWOOD ST NE/8TH ST NE       PROJECT ENGDAG         LOCATION: FRANKLIN ST NE       DESIGNED BYAJC         TO       MONROE ST NE         DRAWN BYAJC / EMO         PROJECT MGRDLL         DIVISION CHIEF					N	
LOCATION: FRANKLIN ST NE       DESIGNED BYADC         TO MONROE ST NE       DIL         DRAWN BYAJC / EMO       DRAWN BYAJC / EMO         PROJECT MGR.       DIL         DIVISION CHIEF       DIVISION CHIEF         LAYOUT PLANS (SHEET 6 OF 6)       DATE						
Image: Indextrol of WORKTOL STITUL     PROJECT MGRDLL       PROJECT MGRDLL     DIVISION CHIEF		LOCATION: FRAN	IKLIN ST N	E CHECI	KED BY DLL	
DIVISION CHIEF       PAVEMENT MARKING & SIGNING       LAYOUT PLANS (SHEET 6 OF 6)		TO MONROI	E ST NE	DRAW	N BYAJC / EM	10
E         DATE         LAYOUT PLANS (SHEET 6 OF 6)         DATE         JUNE 2022           FILE				[		
FILE					IIINE 2002	
SHEET 7 OF 7	IE DATE	LAYOUT PLANS (SF	ILLI 6 UF			
				SHEET	7 OF 7	

STATE

CONTRACT NO.

SHEET TOTAL NO. SHEETS