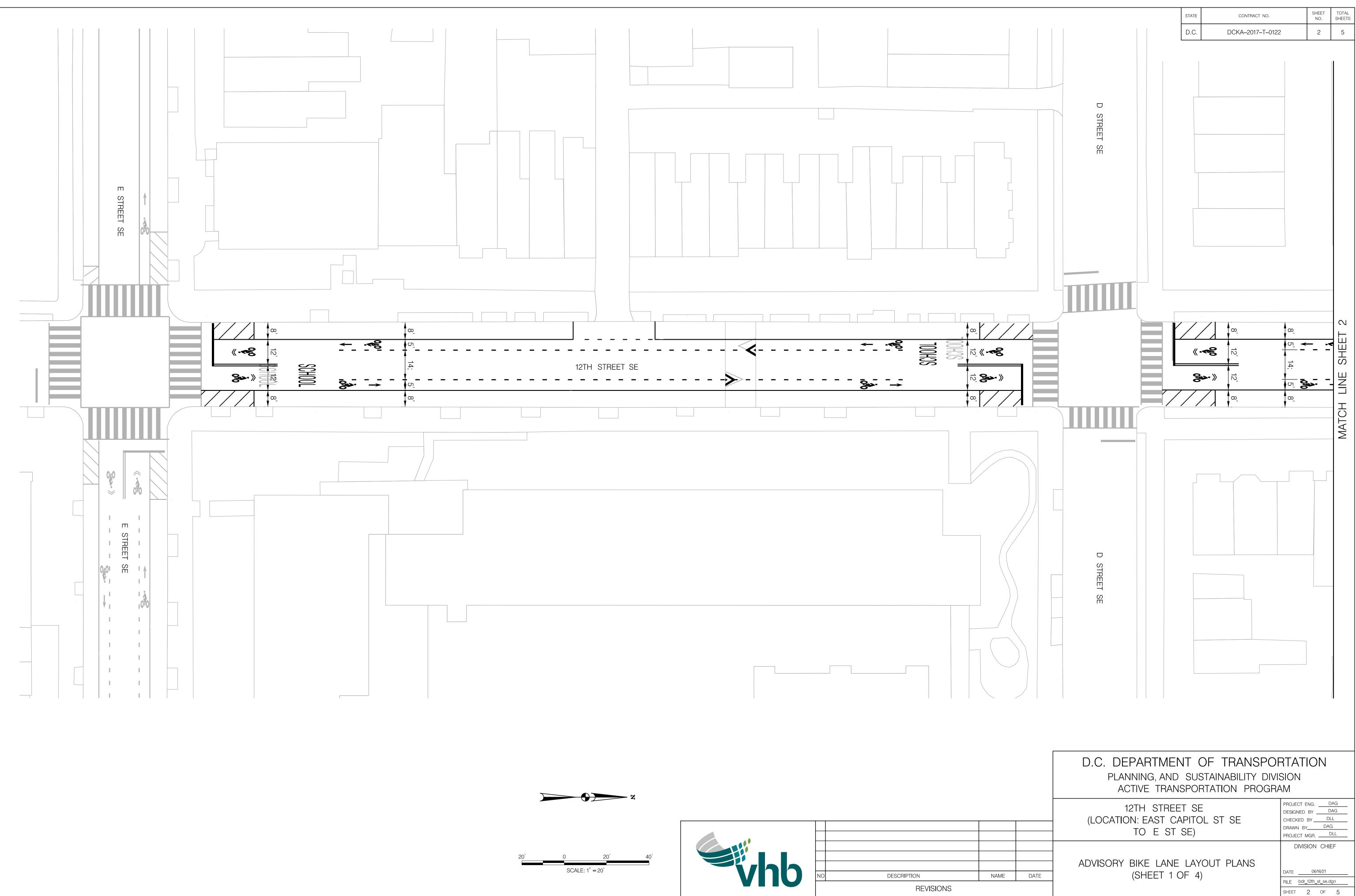


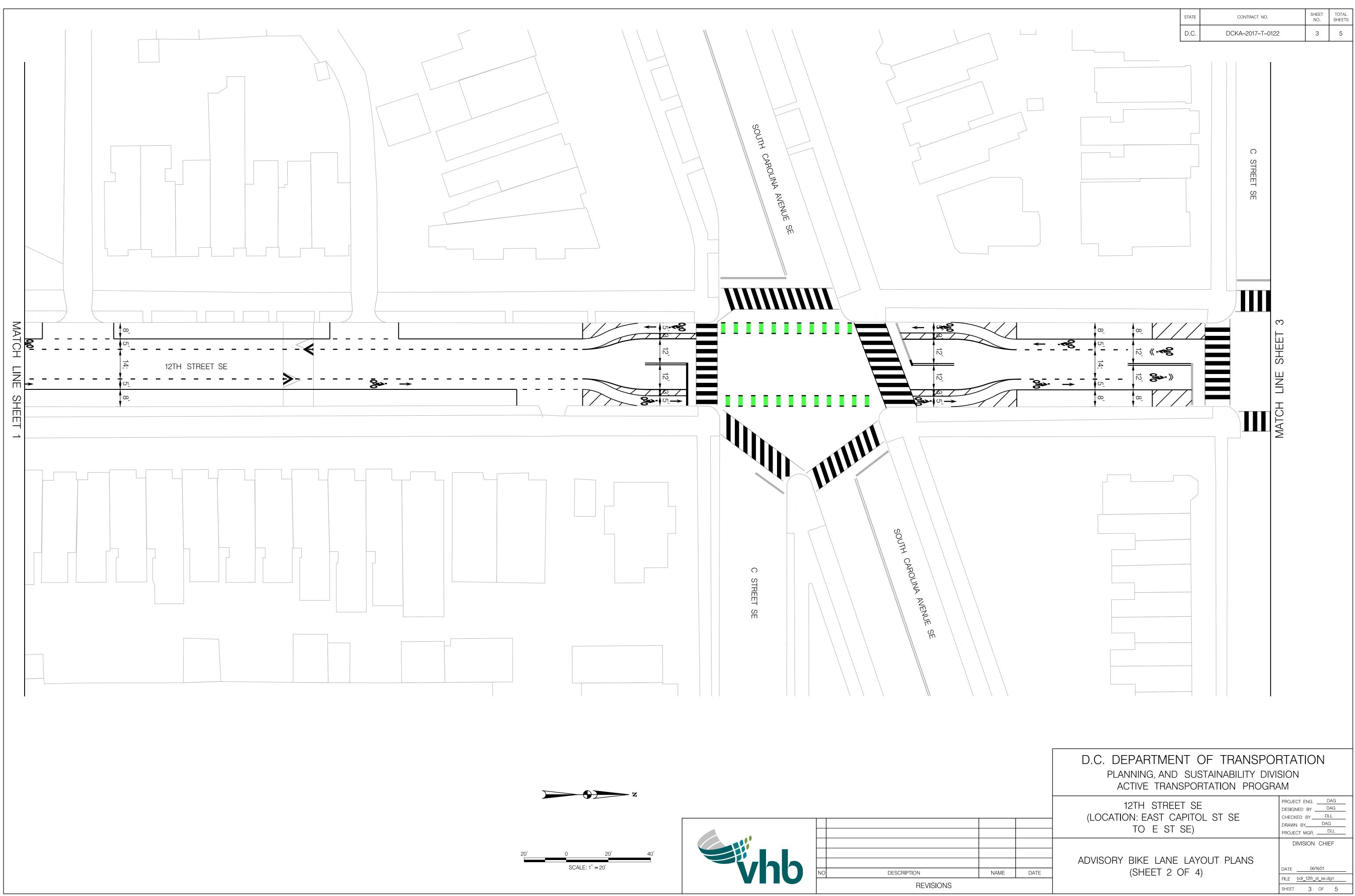




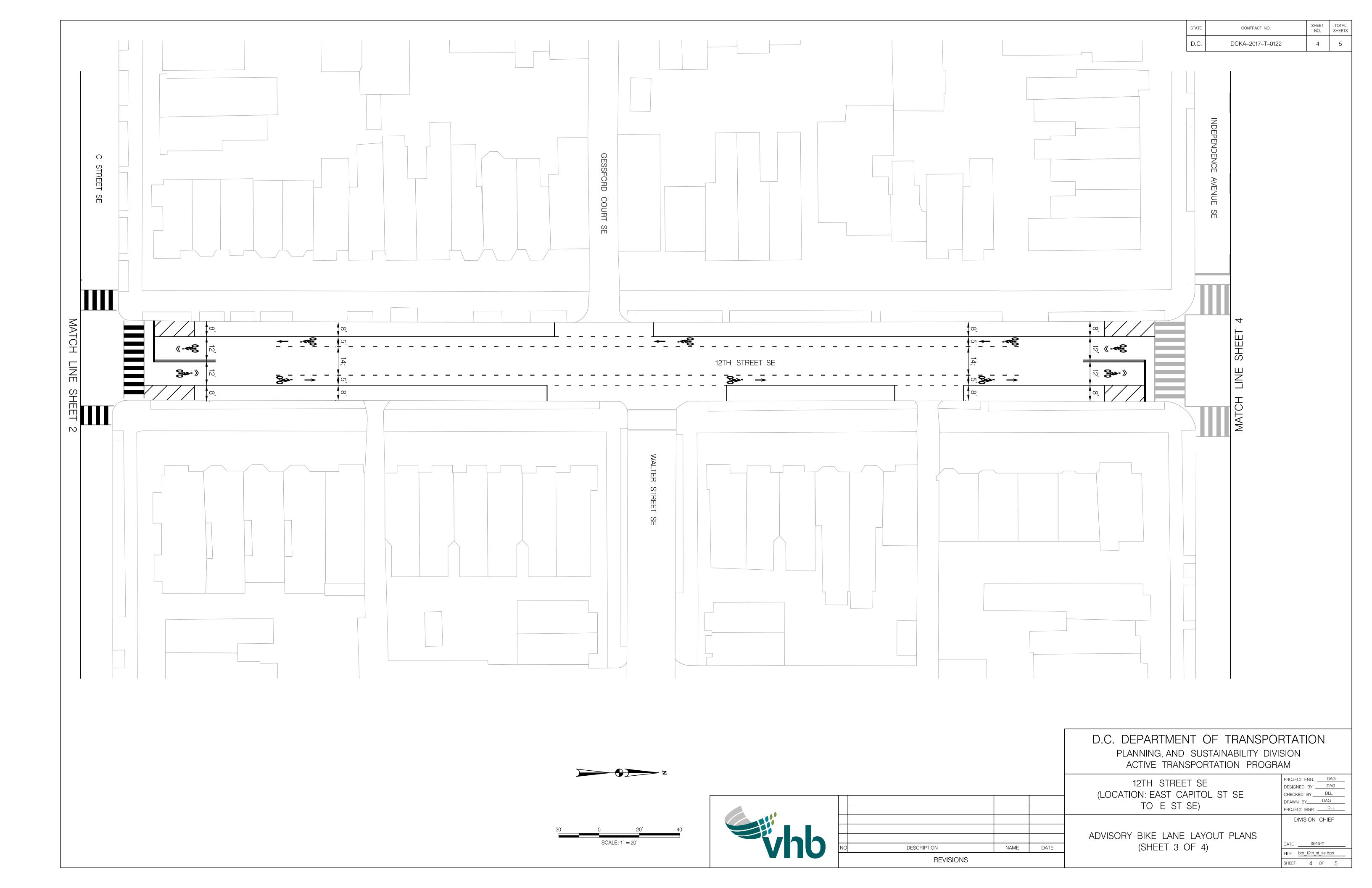
|     |          | <b></b>  |   |  |  |  |  |
|-----|----------|--|---|--|--|--|--|
|     |          | D.C. DEPARTMENT OF TRANSPORTATION<br>PLANNING AND SUSTAINABILITY DIVISION<br>ACTIVE TRANSPORTATION PROGRAM |   |  |  |  |  |
|     |          | 12th STREET SE<br>(LOCATION: EAST CAPITOL ST SE<br>TO E ST SE)   | PROJECT ENG. DAG<br>DESIGNED BY DAG<br>CHECKED BY DLL<br>DRAWN BY DAG<br>PROJECT MGR. DLL |  |  |  |  |
| DAG | 06/16/21 | TITLE SHEET  | DIVISION CHIEF    DATE 06/16/21   FILE title_12th_st_se.dgn   SHEET 1 OF 5                |  |  |  |  |

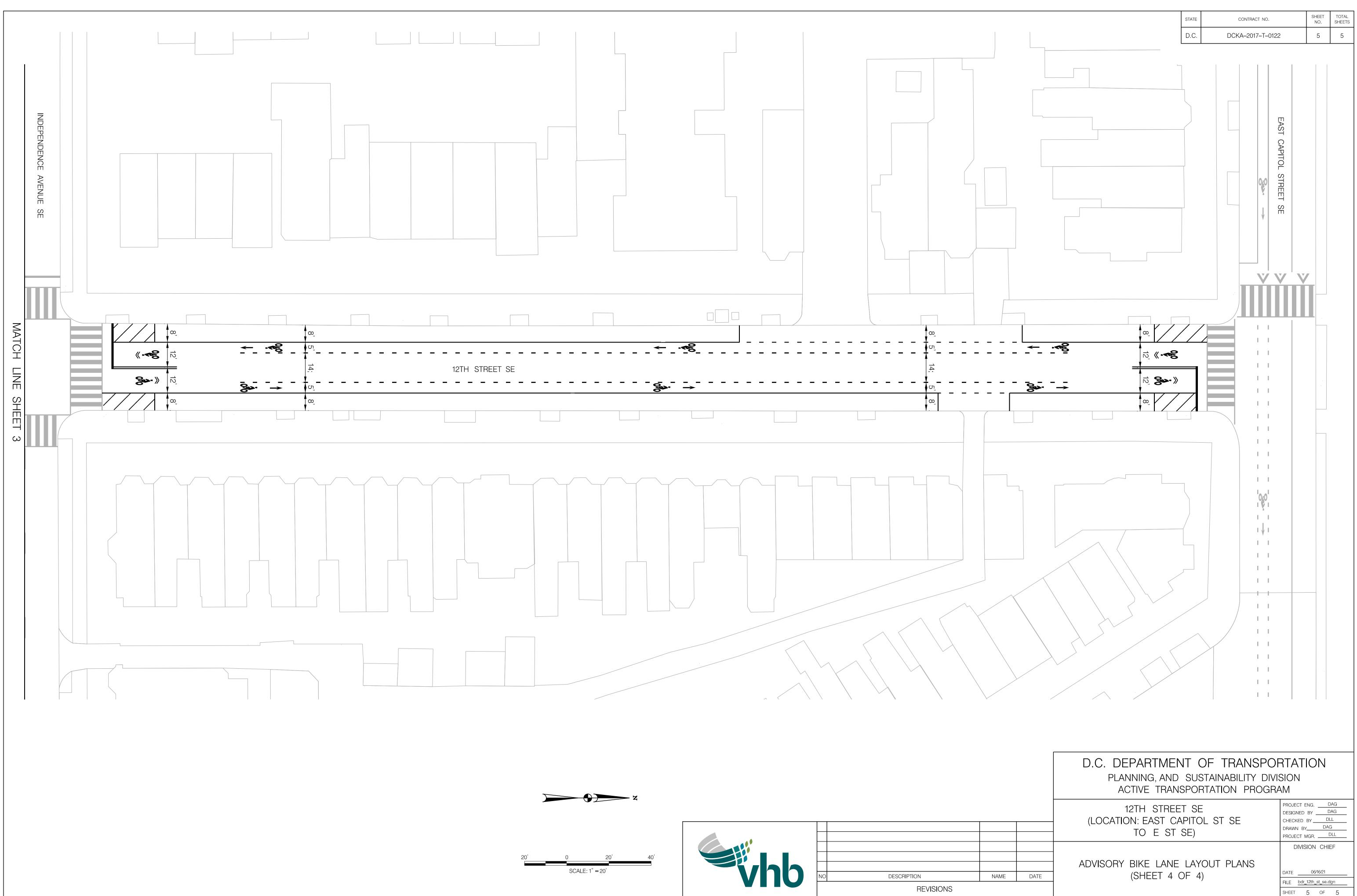


| 40' |  |    |             |     |
|-----|--|----|-------------|-----|
|     | <b>The second seco</b> | NO | DESCRIPTION | NAM |
|     |  |    | REVISIONS   |     |



| 0' | 0      | 20'      | 40' |            |    |                            |   |
|----|--------|----------|-----|------------|----|----------------------------|---|
|    | SCALE: | 1" = 20' |     | <b>vhb</b> | NO | D DESCRIPTION<br>REVISIONS | N |





|     |                     |          |     | <br> |               |   |
|-----|---------------------|----------|-----|------|---------------|---|
|     |                     |          |     |      |               |   |
|     |                     |          |     |      |               |   |
|     |                     |          |     |      |               |   |
| 20' | 0                   | 20'      | 40' |      |               |   |
|     | SCALE: <sup>2</sup> | 1" = 20' |     |      |               |   |
|     | OURLE.              | 1 - 20   |     | NO   | D DESCRIPTION | Ν |
|     |                     |          |     |      | REVISIONS     |   |